TODAY IN GEOGRAPHY.

Please get a blank sheet of printer paper from the front of the room.

You will also need your landform notes, a pencil, ruler, and art supplies (share!)

QUIZ NEXT WEEK

We will have a QUIZ over the material we have covered in class so far.

9/6(B) and 9/7 (A)

Review/PPT

www.ecloseanderson.weebly.com

FJORD




MESA



ARCHIPELAGO




GLACIER



MOUNT DENALI (NOT MCKINLEY)



GOBI DESERT




PENINSULA... DO YOU KNOW WHICH ONE?



SEA



RIVER SYSTEM



AMAZON




LANDFORM LOTERIA!

Today we will be making Loteria cards based on your favorite landforms.

This will be a quiz grade!

Due 9/2 & 9/3!



YOU WILL BE EVALUATED ON...

- Two REAL specific landforms. You may use your textbooks, library books, or electronic devices to look up your landform.
- The Longitude & Latitude of the landform must be written in the top left corner of the card.
- On the back of each card you must include how the landforms were created (internal, external, both). You must also include the country and continent where they are located.
- The landforms must be TRANSLATED into another language. The language of the landforms location would be best.
 - Example: The Colorado River/ El rio Colorado
- The artistry of your work. Effort is key.

SPHERES OF THE EARTH

Extra practice/review if necessary

http://study.com/academy/lesson/the-four-spheres-of-ear th-geosphere-hydrosphere-biosphere-and-atmosphere. html

<u>http://study.com/academy/lesson/interactions-of-earths-s</u> <u>pheres-purpose-and-examples.html</u>